

Research

Integrating Traditional Ecological Knowledge and Ecological Science: a Question of Scale

Catherine A. Gagnon ¹ and Dominique Berteaux ¹

ABSTRACT. The benefits and challenges of integrating traditional ecological knowledge and scientific knowledge have led to extensive discussions over the past decades, but much work is still needed to facilitate the articulation and co-application of these two types of knowledge. Through two case studies, we examined the integration of traditional ecological knowledge and scientific knowledge by emphasizing their complementarity across spatial and temporal scales. We expected that combining Inuit traditional ecological knowledge and scientific knowledge would expand the spatial and temporal scales of currently documented knowledge on the arctic fox (Vulpes lagopus) and the greater snow goose (Chen caerulescens atlantica), two important tundra species. Using participatory approaches in Mittimatalik (also known as Pond Inlet), Nunavut, Canada, we documented traditional ecological knowledge about these species and found that, in fact, it did expand the spatial and temporal scales of current scientific knowledge for local arctic fox ecology. However, the benefits were not as apparent for snow goose ecology, probably because of the similar spatial and temporal observational scales of the two types of knowledge for this species. Comparing sources of knowledge at similar scales allowed us to gain confidence in our conclusions and to identify areas of disagreement that should be studied further. Emphasizing complementarities across scales was more powerful for generating new insights and hypotheses. We conclude that determining the scales of the observations that form the basis for traditional ecological knowledge and scientific knowledge represents a critical step when evaluating the benefits of integrating these two types of knowledge. This is also critical when examining the congruence or contrast between the two types of knowledge for a given subject.

Key Words: Arctic; Inuit; protected area; scale; Chen caerulescens atlantica; traditional ecological knowledge; Vulpes lagopus; Alopex lagopus; local ecological knowledge; scientific knowledge

INTRODUCTION

As defined by Berkes (2008:7), traditional ecological knowledge or TEK encompasses (1) factual knowledge about ecological components and processes, (2) knowledge put into practices of environmental use, and (3) the cultural values, ethics, and philosophies that define human relationships within the natural world (Stevenson 1996, Usher 2000, Houde 2007). To various degrees, all these TEK "categories" have contributed to environmental research and management by improving baseline data on species and ecological processes (Nakashima 1991, Ferguson et al. 1998, Mallory et al. 2003), by providing insights that can be used to develop alternative resource management systems (Berkes and Folke 1998, Turner et al. 2000, Berkes 2008), or by renewing conservation ethics (Berkes 2008).

It has been recognized that TEK may improve resource management, and many ecological assessments and management policies now require the integration of TEK and scientific knowledge (Mauro and Hardison 2000, Usher 2000). The benefits (Berkes 2008, Huntington 2000) and challenges (Agrawal 1995, Nadasdy 2003) of this co-application have led to extensive discussions over the past decades. Nevertheless, work is still needed to diversify and refine methods that make it possible to integrate TEK and scientific knowledge (Huntington et al. 2004*a*, Bart 2006).

Ecological systems operate on a multitude of spatial and temporal scales (Wiens 1989, Levin 1992, 2000), and understanding how processes differ and interact among these scales is one of the great difficulties of ecological research (Wilbanks 2006). An observer can usually specialize in only a subset

¹Canada Research Chair in Conservation of Northern Ecosystems and Centre d'études nordiques, Université du Québec à Rimouski

of existing scales because of the nature of economic motivations, time and logistical constraints, or personal and cultural interests. In particular, scientists and local community members usually have very different motives and access to different observational equipment for studying the natural world.

The most common approach to integrate TEK and scientific knowledge has been to compare factual ecological observations from similar temporal and spatial scales (Huntington et al. 2004a, Gilchrist et al. 2005, Fraser et al. 2006). When applicable, this approach helps to identify the strengths and weaknesses of the information derived from either type of knowledge, signaling gaps in overall knowledge and exposing new research needs (Huntington et al. 2004a,b, Gilchrist et al. 2005). However, a different and less investigated method proposed by Huntington et al. (2004b) focuses on "complementarity rather than concordance in spatial perspectives."

The scales characterizing TEK and science are largely defined by the questions that are asked and the methodologies that are selected, rather than by intrinsic differences between these two types of knowledge. Nevertheless, TEK has generally been recognized as differing from science because it is based on information acquired during longer time series but over smaller and more specific localities (Johnson 1992, Riedlinger and Berkes 2001, Moller et al. 2004). Therefore, TEK usually provides a longer temporal perspective but a geographically restrained view of the system being studied, although this may not always be the case (Table 1). In the Canadian High Arctic, because of the harsh climate encountered during the winter and the migration behavior of certain species, scientific wildlife research has usually been performed during the spring and summer seasons. The costs of traveling in the Arctic have also restrained most studies to one or a few sites, producing detailed yet locally specific data. Because of the Inuit's long history of year-round travel and use of large areas, it is reasonable to expect that combining Inuit TEK, which is one aspect of Inuit cultural knowledge or Inuit Qaujimajatuqangit, with scientific knowledge should increase our overall understanding of Arctic ecology.

In this study we explore the idea of integrating TEK and scientific knowledge by emphasizing their complementarity across spatial and temporal scales.

We present case studies dealing with two wildlife species from the eastern Canadian Arctic. For each species we used our knowledge of the scientific literature and of the local use of natural resources to document TEK, emphasizing spatial and temporal scales that have been poorly investigated by scientific research. We then determined if and how our approach expanded currently documented knowledge and assessed the validity of this approach. When scientific knowledge and TEK were available at similar scales, we also compared these two types of knowledge. To keep this study within our field of expertise and logistical capabilities, we did not include the spiritual and value-based aspects of TEK, although this is an area of potentially great complementarity with science.

METHODS

Study area, people, and general context

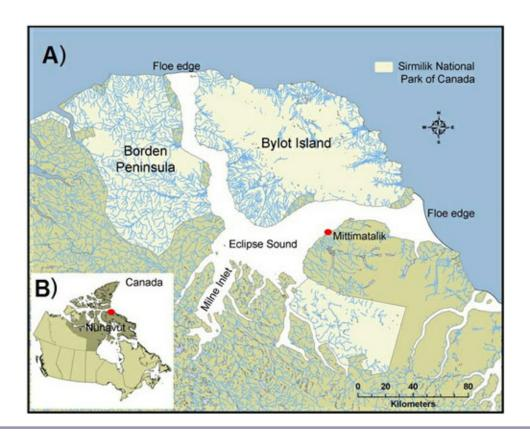
Our work was performed in collaboration with Inuit elders and hunters from Mittimatalik (72°40' N, 77° 58'W), also known as Pond Inlet, a community of 1200 people located on north Baffin Island, Nunavut, Canada (Fig. According 1). archaeological evidence, modern Inuit and their have lived nomadically Mittimatalik area for approximately 4000 yr (Mary-Rousselière 1985). It is only in the decade following the establishment of a federal school in 1959 that most Inuit families settled in the permanent community.

For most of the 20th century, people from the Mittimatalik area participated actively in trading the furs of arctic foxes (Vulpes lagopus). Even after settlement, fur trading remained an important economic activity until the collapse of the fur market in the 1980s (Robinson 2005). Today, Mittimatalik has a mixed economy consisting of wage salaries, transfer payments, and land-based subsistence activities. The latter are usually associated with ringed seal (*Phoca hispida*), bearded (Erignathus barbatus), narwhal (Monodon monocerus), caribou (Rangifer tarandus), polar bear (Ursus maritimus), arctic char (Salvelinus alpinus), greater snow goose (Chen caerulescens atlantica), and arctic fox (Riewe 1992, Priest and Usher 2004). The main spoken language in the community remains the native language, Inuktitut, although English is known by a large portion of the population.

Table 1. Representative examples of studies combining traditional ecological knowledge (TEK) and scientific knowledge. The summary describes whether TEK provided a smaller/larger or shorter/longer scale of spatial and temporal information compared to available scientific knowledge.

Research subject	Study location	Spatial scale	Temporal scale	References
Winter ecology and habitat use of Common eider (Somateria mollissima sedentaria)	Belcher Islands, Canada	Smaller geographical area	Longer time series	Gilchrist et al. (2005) Gilchrist et al. (2006)
Biodiversity conservation in populations of Brook charr (Salvelinus fontinalis)	Mistassini Lake, Canada	Smaller geographical area	Longer time series	Fraser et al. (2006)
Ecology, behavior, harvest trends, and causes of population decline of sooty shearwater (<i>Puffinus griseus</i>)	Rakiura, Poutama, and Titi Islands, New Zealand	Smaller geographical area	Longer time series	Lyver (2002)
Identification of essential fish habitats for several groundfish species	Irish Sea, UK	Smaller geographical area		Bergmann et al. (2004)
Flooding, ecology, and environmental management history of a wetland targeted for rehabilitation	Kanyapella Basin, Australia	Smaller geographical area	Longer time series	Robertson and McGhee (2003)
Movement and population decline of white-winged and surf scoters (<i>Melanitta fusca</i> and <i>M. perspicillata</i>)	Alaska, USA, and Northwest Territories, Canada	Smaller geographical area		Huntington et al. (2004)
Historical changes in distribution and abundance of a population of arctic tundra caribou (<i>Rangifer tarandus</i>)	South Baffin Island, Canada	Larger geographical area	Longer time series	Ferguson and Messier (1998)
Conservation of bumphead parrotfish (Bolbometopon muricatum)	West Solomon Islands	Smaller geographical area	Longer time series	Aswani and Hamilton (2004)
Trends in harvest, behavior, and migrating movements of Atlantic cod and lumpfish (<i>Gadus morhua</i> and <i>Cyclopterus lumpus</i>)	Newfoundland, Canada	Smaller geographical area	Longer time series	Neis et al. (1999)
Ecology of arctic fox (Vulpes lagopus) and greater snow geese (Chen caerulescens atlantica)	North Baffin Island, Canada	Larger geographical area	Longer time series	This study

Fig. 1. Study area. (A) Close-up of the study area showing north Baffin Island and Bylot Island, Nunavut, Canada. The community of Mittimatalik is the closest and largest settlement located near the Sirmilik National Park of Canada (lighter beige). (B) Location of the Nunavut territory (darker beige), in which the red circle indicates the general study area location.



In 2001, Sirmilik National Park of Canada (Sirmilik NPC) was created, and its boundaries include Bylot Island and sections of northern Baffin Island. Biophysically, the park is characterized by mountainous and glaciated terrains, deep fjords, and a fauna and flora typical of the Arctic Cordillera and Northern Arctic ecozones (Environment Canada 2005). Bylot Island is also the largest known breeding site for greater snow geese worldwide (Reed et al. 1998). As the main users of the park, the community of Mittimatalik participates in the co-management of Sirmilik NPC. Parks Canada launched an Inuit knowledge project (Inuit Knowledge Project 2009) in 2004 to increase the inclusion of Inuit TEK into the understanding and management of Nunavut parks. We worked in collaboration with the Parks Canada Inuit Knowledge Project, which allowed us to benefit from the guidance of the Mittimatalik Inuit Knowledge Working Group. This group contained three elders and one youth from the community and served as an overseeing body to ensure that our study addressed local interests. We interacted with members of the Mittimatalik Inuit Knowledge Working Group as frequently as possible through meetings (n = 3), written updates, and informal discussions. See Gagnon and Berteaux (2006) for further details regarding the political and scientific context of this study.

Our study concentrated on knowledge about arctic foxes and greater snow geese, or *tiriganiaq* and *kanguq*, respectively, in Inuktitut. These two species were studied because people from Mittimatalik hunt them and expressed their desire to contribute knowledge about them. Both species

are also important components of the local terrestrial ecosystem (Gauthier et al. 1996, Bêty et al. 2002) and have been extensively studied by scientists in the area, which allowed for knowledge integration at the same population level. Finally, arctic foxes and snow geese were species for which management was not a source of conflict; this greatly facilitated our study (Fig. 2).

Review of scientific information

The autoecology of a species can be decomposed into a large number of themes and subthemes, and how these categories are defined is largely subjective. Here, we investigated three categories of information for each species. For arctic fox, we looked at winter feeding, denning areas, and the arrival of red fox (Vulpes vulpes) in the area. For snow geese, we considered the molting cycle, fall migration, and trends in numbers and distribution. These categories represent important components of each species' local ecology, as well as areas of interest to both scientists and local experts, that could potentially provide large amounts of complementary information. For each topic, we performed a thorough review of published and unpublished scientific information, and determined whether research had been performed at the local study site or elsewhere nationally and internationally. Five scientists who were experts on foxes and four who were experts on geese were also consulted to ensure that all available knowledge to date was reviewed. A brief resume of available scientific information is given in the results section, and more detailed reviews are provided in Appendix 1.

Collection of Inuit traditional ecological knowledge

The TEK aspect of our study was initiated by two consultation meetings held in Mittimatalik in February and March of 2005. Upon approval from the community, we documented TEK using several qualitative research approaches that included workshops, semi-directive interviews, mapping, focus groups, participatory observations, and an elders-youth camp (Grenier 1998, Huntington 1998). These were spread over four visits to Mittimatalik from February 2005 to July 2006, for a total of seven months spent in the community (see

Gagnon 2007 for details). A final community presentation was also given in Mittimatalik in March 2008.

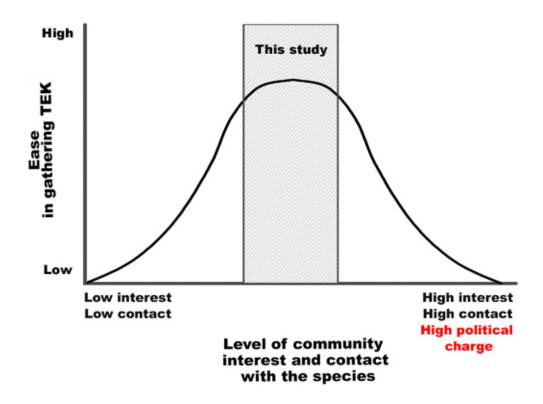
We started the first phase of TEK collection using semi-directive interviews (Grenier 1998, Huntington a method that allows unanticipated information to emerge (Ferguson and Messier 1997, Huntington 1998). Between May and September 2005, we interviewed 21 persons considered local experts on geese, foxes, and the land. Interviews opened with questions about the informant's place of birth and and the seasonal hunting and traveling areas he was most familiar with. This provided a temporal and spatial context for the information collected later on topics related to the ecology and natural history of foxes and geese, their current and traditional uses, and their cultural importance (see Appendices 2 and 3). With the assistance of a professional interpreter, we conducted interviews in both English and Inuktitut. Being born and raised in Mittimatalik, the interpreter helped identify exact geographical locations and associated place names, stimulated conversations, minimized the likelihood of translating errors because of differences in local dialects. As recommended by the elders, a local student was hired to record the interviews on video.

Analysis and verification of data

We analyzed the English transcripts of the interviews by codifying segments of the transcripts according to the topic(s) they covered, using both deductive (predefined) and inductive (defined a posteriori) coding (Miles and Huberman 2003). We also digitized and georeferenced all the spatial information to produce comprehensive maps.

To begin the validation of our results (Creswell 1998), we worked in Mittimatalik from May to July of 2006 with a local research assistant to clarify confusing segments of the interviews and to discuss interpretations. Four verification workshops were organized on 20–22 June, each with four participants who were elders and/or hunters, to confirm and discuss our findings. From 11 to 17 June 2006, we also participated in an elder-youth camp we had organized in collaboration with the local elders' committee. A total of 18 participants attended the camp, including six elders and/or hunters, 10 youth, and two researchers. Focus

Fig. 2. A conceptual graph showing how the level of the local community's interest in and contact with a given species influences the ease with which it is possible to gather traditional ecological knowledge (TEK) about this species. When a community has little interest in or contact with a given species, e.g., some cryptic insects, TEK is low and therefore cannot be gathered productively (left side of the curve). Conversely, when the community is highly interested in a species, issues surrounding this species can be locally strongly politically charged, e.g., polar bears in some communities, and TEK can become difficult to acquire without bias (right side of the curve), although responses can be broad and diverse. The arctic fox and greater snow geese studied here provided an ideal context to collect TEK (gray area, center of the graph), because both species are visible and harvested but do not incite strong reactions.



groups and informal discussions held during the camp allowed us to evaluate the congruence of information gathered using different approaches (Creswell 1998).

Unless stated otherwise, we report results based on first-hand observations provided by the informants. Because we used semi-directive interviews, answers from local experts did not always address every topic. Consequently, when appropriate, we present the results as frequencies of informants' observations about a topic, in the form of the ratio of the number of informants who made a particular observation to the number of informants who did

discuss the topic pertaining to the observation. Such frequencies provide relative indices about the level of agreement for particular observations. When the potential for confusion exists in the interpretation of these ratios, we specify who was not included in the numerator and/or denominator. For each topic, it is possible that the sum of the numerators may be greater than the denominator in situations in which observers provided more than one specific observation or detail. We excluded from the analyses any observations made by an informant who had explicitly mentioned his lack of knowledge about the specified topic.

CASE STUDIES

Winter feeding ecology and distribution of the arctic fox

According to 16 local experts who mentioned at least one item eaten by arctic foxes, the winter diet of arctic foxes is made up of items from various sources. Of these experts, 11/16 mentioned lemmings (Dicrostonyx groenlandicus and Lemmus trimucronatus), 12/16 mentioned carcasses of sea mammals, 2/16 referred to caribou (Rangifer tarandus), and 1/16 cited arctic hare (Lepus arcticus). One expert said that artic foxes eat birds, although the species were not identified, and another referred to food caches. Three of the 16 experts called foxes scavengers who feed on, according to one expert, anything they can find. Of the dozen informants who indicated that arctic foxes fed on the carcasses of sea mammals, 7/12 specified that the animal remains originated from beached animals, 5/12 said that they were leftovers from polar bear kills, and 3/12 referred to carcasses left behind by hunters. Some informants did not specify the origin of the carcasses, whereas others identified more than one source.

When discussing the winter diet of arctic foxes, 11 of 21 informants reported the existence of two overwintering strategies used by arctic foxes, one involving mainly the use of tundra and the other the use of sea ice. The remaining 10 informants did not report on this topic. The 11 informants who commented on these two strategies also mentioned one or more physical characteristics distinguished the two types of foxes. Of the respondents commenting on the "land" fox, 8/11 said that it had thicker fur, 4/11 reported that its fur was whiter, and 1/11 described its fur as longer. Two of the 11 said that the land fox was larger, and one each said that it had less oily fat, had a thinner skin, was better to eat, and turned white earlier in the winter. For each characteristic, the experts left out of the numerator, e.g., 3/11 for thicker fur, did not report on the variable. Seven out of 11 informants provided potential reasons for the physical variations between the land and "sea" fox, whereas the remaining four did not comment. Six out of seven mentioned differences in food sources as the main reason, and one of the seven stated that temperature differences between the floe edge and the land could explain variations in fur thickness. While discussing this phenomenon during verification workshops, informants stated that land foxes were generally trapped on the mainland and

at the end of inlets, whereas sea foxes were mostly trapped at the floe edges (Fig. 3).

A large proportion of informants (17 of 21) also reported on a migration occurring in March–April, during which foxes move toward the sea ice to feed on newborn ringed seal pups. The remaining four informants did not raise this topic.

The winter diet of arctic foxes has rarely been quantified (Roth 2002), and there is currently no scientific information regarding the winter feeding habits of arctic foxes from the Mittimatalik area. Based on studies conducted elsewhere, the arctic fox is considered an opportunistic omnivore (Fay and Stephenson 1989, Angerbjörn et al. 1994, Roth 2002, Eide et al. 2005), and its winter diet can consist of various items depending on the habitat occupied (see Appendix 1 for details). Studies have suggested that two foraging strategies, one terrestrial and one marine, may be adopted by different segments of arctic fox populations, although this has not been shown to occur in the winter (Roth 2002; see Appendix 1).

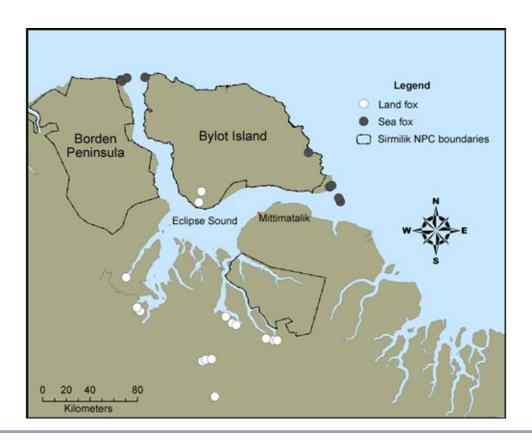
Scientists have also documented that arctic foxes may prey on ringed seal pups by entering their subnivean birth lairs in the spring (Smith 1976, Hammill and Smith 1991, Furgal et al. 1996). Although this behavior has been recorded in Admiralty Inlet, about 250 km west of Mittimatalik, low predation rates were reported (Furgal et al. 1996).

Arrival of the red fox in the area

When 21 interview subjects were asked about the first time they sighted red foxes in the Mittimatalik area, only 17 were able to comment. Of those, 13/17 remembered the first time they had seen a red fox. For one, it was in 1943 near Igloolik; 2/13 first saw red foxes in 1947–1948 near Mittimatalik; 8/13 had their first sighting during the 1950s and 2/13 in the 1960s. Of the remaining informants, three remembered having always seen an occasional red fox and one observer believed that they had always been around, based on his father's comments.

From a scientific perspective, a northward expansion in the distribution of red foxes has been observed in North America, Europe, and Eurasia over the last century (Macpherson 1964, Chirkova 1968). This coincided with a reduction in the abundance and distribution of arctic fox (Chirkova

Fig. 3. General spatial distribution of "land" and "sea" arctic fox (*Vulpes lagopus*), according to the traditional ecological knowledge reported by local experts from Mittimatalik, Nunavut, Canada.



1968, Angerbjörn et al. 1994). This reduction motivated many investigations, mainly in Europe, to examine the relationship between the two species (see Appendix 1).

Pelt records are the only published information regarding the colonization of Baffin Island by red foxes (Macpherson 1964). According to these approximate records, red foxes were present on south Baffin Island around 1918 and reached Mittimatalik and Arctic Bay in 1947 and 1948, respectively (Macpherson 1964). The first scientific mention of a red fox on Bylot Island dates from 1977 (Kempf et al. 1978).

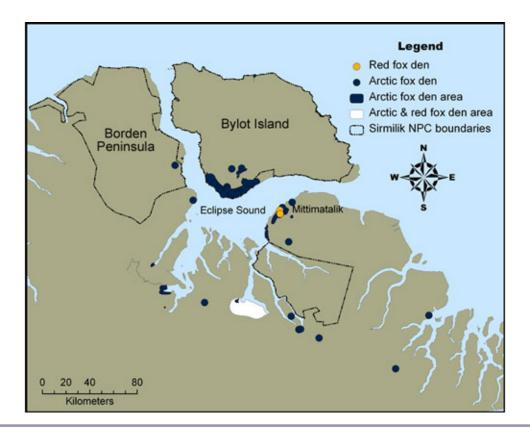
Locations and characteristics of arctic and red fox denning areas

Many denning locations, for both arctic and red foxes, have been reported by local experts (Fig. 4).

Of the experts, 17/21 described the characteristics that define a good denning habitat, 13/17 mentioned the need for sandy soil or a sandy area, 2/17 referred to the presence of fish, and one each mentioned places with soil, low-lying areas, and little hills where foxes can dig. The other four informants did not report on these variables.

Detailed scientific investigations of fox dens have been performed on a 425-km² study area on Bylot Island (Szor et al. 2008). Analyses of 83 dens revealed that dens were preferably excavated on mounds or steep slopes with southern exposures, in the proximity of streams, and on sandy substrates (Szor et al. 2008). Dens were also preferentially located at sites with a high ground temperature, high depth to permafrost, and low snow cover in spring. Of the 83 dens, 27 had been used at least once for reproduction between 2003 and 2005. Analysis revealed that, although food resources positively influenced the selection of reproductive dens, arctic

Fig. 4. Locations of arctic fox (*Vulpes lagopus*) and red fox (*V. vulpes*) dens and denning areas, as reported by the local experts from Mittimatalik, Nunavut, Canada, interviewed in this study.



foxes tended to avoid reproducing in dens located in the vicinity of other dens (Szor et al. 2008). Characteristics of arctic fox dens investigated in other arctic regions are consistent with the findings of Szor et al. (2008; see Appendix 1).

Molting cycle of greater snow geese

Of the 14 informants familiar with the molting cycle of geese, 12/14 mentioned that non-nesting geese molt earlier in the season than do nesting geese, and the other two did not comment on the relative timing of molt for breeding vs. nonbreeding geese. Nine of these 14 informants provided information about the time of year during which non-nesting geese molt, indicating that molt occurs through the month of July. In addition, seven of these nine informants gave more specific information: 6/7 specified that non-nesting geese start molting at the end of June,

and 1/7 reported that they start in the middle of July. For nesting geese, 10 informants stated that the timing of the molt generally corresponded with the time when goslings have hatched and grown bigger, which, according to one of these 10 informants is around the middle of July. Of the remaining four informants, one was interviewed on 26 July and mentioned that nesting geese would molt later than the interview date. The other three were interviewed on 27 July, 5 August, and 9 August, and said that nesting geese were in the midst of molting during the time of their interviews.

Various observations regarding molting locations for nesting and non-nesting geese were recorded (Fig. 5). Of 14 informants providing comments on molting locations, 4/14 indicated that they did not know if non-nesting geese went to a particular site to molt, 4/14 stated that nesting and non-nesting geese never molt together, one denied any

knowledge of whether these two segments of the goose population molt together, and one stated that they both molt on Bylot Island. Nesting geese were reported to gather around ponds by two respondents, and three said that non-nesting geese molt on higher ground. Finally, of seven informants who discussed changes in goose molting locations, 4/7 mentioned that there had been no change in molting locations in the past several decades, whereas 3/7 could not give an opinion because they had not been to their regular goose hunting grounds recently.

There are no published scientific data regarding the molt of geese from Bylot Island. Field observations performed on Bylot and studies performed elsewhere revealed that nesting geese start molting two to three weeks after goslings have hatched, and molt lasts around three weeks (Mowbray et al. 2000, G. Gauthier, *personal communication*). Based on reproductive data from Bylot Island (Gagnon et al. 2004), breeding geese should usually start to molt around 31 July and regain flight around 20 August, but this may vary (Bêty et al. 2003; see Appendix 1).

Approximately 90% of radio-collared female geese that did not nest or had failed in their nesting attempt departed Bylot Island between the end of June and the middle of July to molt elsewhere (Reed et al. 2003). Nevertheless, in 1999, around 700 non- or failed nesting geese were observed molting on the Island on 15 July, and five geese were believed to have completed their molt between 31 July and 8 August (Reed et al. 2003). Large concentrations of molting geese, most of them non- or failed nesters, were observed in 1993, 2006, 2007, and 2008 in an area located approximately 200 km south of Bylot Island (A. Reed and M. R. Evans, personal communication). However, it is unclear if these geese were present on Bylot Island earlier in the summer, prior to molting (G. Gauthier, personal communication). According to Abraham (1980), studies performed in the Hudson Bay have also shown spatial differences in molting between nesting and non-nesting lesser snow geese (Chen caerulescens caerulescens).

Goose migration: timing of fall migration, routes, and stopover sites

Sixteen of 21 informants indicated that they were familiar with goose migration. Most of them identified consistent periods during which geese leave on fall migration: 13/16 informants stated that

geese start to leave at the end of August through September, and 3/16 said that they leave after molting. According to 15 of these 16 experts, geese do not leave simultaneously, but rather in small groups; the other expert had no comment. Geese reportedly follow similar paths during the fall and spring migrations, flying along a north-south axis that passes over the fjords and inlets of north Baffin Island (Fig. 6). Several stopover sites were identified in the north Baffin fjord lowlands in which geese are said to gather and feed before resuming their migration.

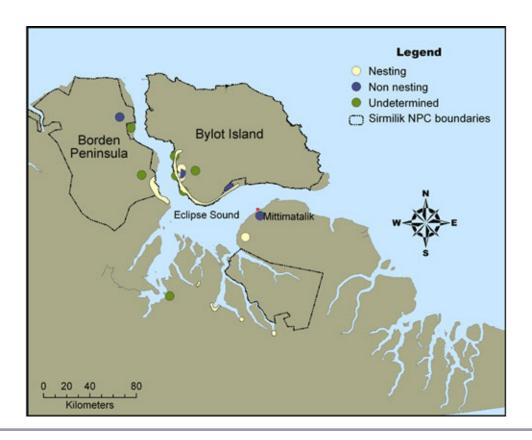
The scientific information available regarding the migration pattern of geese nesting in the High Arctic is based on five reproductively successful female greater snow geese tracked by satellite telemetry from Bylot Island to their wintering grounds (G. Gauthier, personal communication). The tracked birds departed Bylot Island between 28 August and 3 September, spending a few days on the north coast of Baffin Island before flying south (Blouin 1996; see Appendix 1). Surveys performed in 2006, 2007, 2008 also suggest that Steen approximately 250 km south of Bylot Island, may be an important stopover site for geese migrating to Bylot Island in the spring (M. R. Evans, personal communication).

Trends in goose population size and distribution

Descriptions of local size variations in the goose population were not consistent among the 12 informants who commented on this topic: 4/12 stated that the numbers remained unchanged, 2/12 mentioned an increase, 2/12 mentioned a decline, and 4/12 said that they did not know (Table 2). Four out of 12 further reported that the goose population always varied between years (Table 2). Increases and decreases in goose abundance have been recorded for various locations (Fig. 7, Table 2).

Twelve of 15 informants reporting on the distribution of geese indicated that geese are more widely dispersed now than they were in the past. The other three informants did not indicate whether geese are currently more or less dispersed. Only one informant did not recall any changes in goose distribution (Table 2). During verification workshops, the general consensus was that geese are more dispersed than they were in the past.

Fig. 5. Molting locations for nesting and non-nesting greater snow geese (*Chen caerulescens atlantica*), as reported by the local experts from Mittimatalik, Nunavut, Canada, interviewed in this study. Informants did not specify the breeding status (nesting, non-nesting, or both) of molting geese encountered on locations marked as "undetermined."



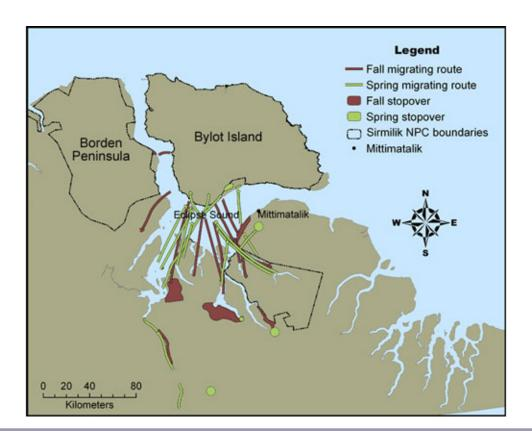
Many of the 15 informants made comments about goose distribution and abundance on Bylot Island: 8/15 stated that the goose population on the island had declined, 3/15 reported that geese are no longer restricted to Bylot, one did not observe any change, and 3/15 did not comment specifically about Bylot (Table 2). Descriptions of groups of geese so numerous that they looked like snow patches were recalled by six informants to illustrate a decline in certain areas. Comments were also made about geese being currently more abundant near the communities of Igloolik and Arctic Bay.

Ten informants provided timelines for when they started observing changes in goose distribution and/or abundance, and 14 commented on the reasons they perceived to have caused the changes. Of the first group, 3/10 indicated that changes had been

observed since biologists started the goose surveys in the region, 2/10 had been noticing changes since the 1990s, and 2/10 had marked changes in recent years (Table 2). Disturbance because of research and the use of helicopters by biologists were cited by 11/14 and 9/14 informants, respectively, as the main cause of these changes, followed by disturbance because of hunting by the community, such as noise associated with snowmobiles and rifles, which was mentioned by 6/14 informants, and high hunting pressure in certain areas, which was cited by 4/14 (Table 2).

According to scientific surveys conducted on spring staging grounds, the total greater snow goose population has grown from < 40,000 birds in the mid-1960s to approximately 700,000 birds in 1997 (Reed et al. 1998). Aerial surveys conducted on

Fig. 6. Fall and spring migration routes and feeding stopover sites of greater snow geese (*Chen caerulescens atlantica*), as reported by the local experts from Mittimatalik, Nunavut, Canada, interviewed in this study.



Bylot Island, from 1983 to 1993, also revealed an increase in the number of adult geese and goslings, which peaked in 1993 (Reed et al. 2002; see Appendix 1). Numbers decreased slightly between 1998 and 2003 but remained much higher than in 1983 (Reed et al. 2002, J. Lefebvre, *unpublished data*). These recent aerial surveys also showed that brood densities and distribution varied depending on goose abundance. The number of geese summering on Bylot Island is thought to be influenced by breeding success, which in turn may be strongly influenced by spring climatic conditions (Reed et al. 2004) and predation pressure (Bêty et al. 2002).

Over the last 20 yr, scientists have seen no evidence of consistent changes in the distribution of nesting sites used by snow geese on Bylot Island. Changes in distribution have been observed, but were always short-lived and are perceived to be related to specific annual causes such as local snow melt patterns (G. Gauthier, *personal communication*). Unpublished information dating back almost 40 yr is, however, being analyzed that may show changes over this extended period (A. Reed, *personal communication*).

DISCUSSION

We found many cases of complementarity between the TEK we collected and current scientific knowledge. The integration of TEK and scientific knowledge expanded the spatial and temporal scales of documented scientific knowledge about arctic foxes and greater snow geese. However, TEK and scientific knowledge complemented each other more efficiently for foxes than for geese. We explain the reasons for this and address the similarities and

Table 2. Summary of Inuit traditional ecological knowledge pertaining to changes in the abundance and distribution of greater snow geese (*Chen caerulescens atlantica*), as reported by 13 and 15 local experts from Mittimatalik, Nunavut, Canada, interviewed in this study, respectively. The temporal scale includes knowledge dating back to the 1940s, and the spatial scale is Bylot Island and the northern part of adjacent Baffin Island. Timelines for the observations based on reports from 10 experts and reasons perceived to have caused the changes based on reports by 14 experts are also summarized.

Торіс	Comments on population trend	Number of informants
Overall population trend	The overall abundance did not change	4
	More geese in general	2
	Fewer geese in general	2
	Don't know	4
	There are interannual variations in goose abundance	5
Variations in distribution	Geese are more scattered and have relocated	12
	Increased goose abundance in specific areas	10
	Decreased goose abundance in specific areas	9
	Less concentrated on Bylot Island	3
	Decline in numbers on Bylot Island	8
	There are no changes in goose distribution	1
	There are fewer non-nesting geese on Bylot	1
Timeline for the observations	Since goose biologists started their surveys on Bylot Island (early 1980s to early 1990s)	3
	Since the 1990s	2
	In recent years	2
	Since the extensive use of rifles and snowmobiles (1970s)	1
	In comparison with childhood (1940s)	1
	In comparison with childhood (1950s)	1
Reasons for changes	Goose biologists doing their research	11
	Use of helicopters	9
	Hunting pressure in specific areas	4

	Use of new loud equipment, e.g., snowmobiles and ifles, to hunt geese	6
A	all the planes coming and going from Mittimatalik	2
	ncrease in fox population following the trapping ecline	2
G	Geese hiding away	2

differences between TEK and scientific knowledge when both were available at the same scale. We close by discussing the implications of our study for wildlife resource management and for future research.

Expansion of documented knowledge through the integration of traditional ecological knowledge and scientific observations

TEK broadened current scales of scientific knowledge in several areas. For instance, TEK pertaining to the winter feeding ecology of arctic foxes expanded current scientific knowledge at both the spatial, i.e., from tens to hundreds of kilometers, and temporal, i.e., from summer to annual, scales. Scientific information is currently lacking regarding the winter diet of the regional fox population, and, because arctic fox are opportunistic omnivores that occupy various habitats, it is difficult to generalize from the few winter dietary data we have for other populations (Fay and Stephenson 1989, Angerbjörn et al. 1994, Roth 2002, Eide et al. 2005; Appendix 1). TEK added to our knowledge regarding the ecology of the regional fox population by providing: (1) evidence that local arctic foxes use a variety of habitats during winter, from land to sea ice; (2) an overview of foods consumed by local arctic foxes during the winter; (3) insight into the importance of seal pup consumption for arctic foxes in early spring in the area, and (4) insight into the existence of two distinct strategies, one marine and one terrestrial, that foxes use to take advantage of different winter resources in the area. TEK also provided information regarding differences in fur characteristics between foxes adopting these two strategies; to our knowledge, this has not been documented scientifically. The existence of two strategies has only been documented by scientists outside of this

study region, wherein results were based on foxes' summer diets in areas in which foxes have access to large bird colonies (Fay and Stephenson 1989, Eide et al. 2005), or at a pan-arctic scale across fox populations living in very different habitats (Angerbjörn et al. 1994). Roth (2002, 2003) suggested that distinct segments of fox populations might use different winter foraging options, one terrestrial and one marine, based on the proportion of marine food in the diet of arctic foxes from Hudson Bay, Canada. However, his analysis found no evidence of the two strategies among this population.

At the regional scale, TEK complemented current scientific knowledge about fox denning locations by extending known denning sites to an area of ~23,000 km² compared to the 425-km² area studied on Bylot Island. In areas in which the spatial scales of TEK and scientific knowledge were the same, e. g., the south plain of Bylot Island, scientific knowledge was more detailed at locating denning sites.

In the case of the greater snow goose, TEK extended the spatial scale of scientific knowledge about the molting locations and migration stopovers used by geese. Molting areas outside of Bylot Island covering approximately 13,000 and 22,000 km² used for migration stopovers were identified. However, recent scientific surveys provided information on major molting locations and potential stopover sites (A. Reed and M. R. Evans, personal communication) located 200-250 km south of Bylot Island. These locations were unknown to the local experts we interviewed. This exposes a limit to the spatial extent of regional TEK. Data from satellite telemetry also determined the migration patterns of some individual geese over continental distances. For the most part, though,

TEK and scientific observations regarding the molting cycle and migration pattern of geese covered similar seasonal and regional scales.

There was a large degree of overlap between the temporal and spatial scales of TEK and scientific observations on the topics of regional goose abundance and distribution. For goose distribution, TEK presented some spatial complementarity to scientific observations by providing information on sites outside of Bylot Island, thus extending the documented observations to ~14,000 Comments on localities beyond the Mittimatalik region, in which people have observed increases in goose populations, also broadened the spatial scale of observations outside the region. Although TEK also provided a historical perspective on goose abundance by extending the observation period to 65 yr, compared to the 25 yr covered by scientific surveys, most TEK extended approximately 25 yr. investigating goose abundance distribution on Bylot Island, TEK provided smallscale details on changes in goose distribution at specific sites, whereas systematic detailed scientific surveys covered the entire south plain of the island. Through population surveys of spring staging areas, scientific investigations also provided information on the overall greater snow goose population on a continental scale and an annual time scale extending beyond the regional and seasonal TEK.

Our results highlight prominent differences in the level of spatio-temporal complementarities between TEK and scientific knowledge when investigating the ecology of arctic foxes vs. that of snow geese. In the case of arctic foxes, detailed scientific studies have been conducted over a relatively short period, i.e., < 10 yr, on a limited geographical scale, i.e., the south plain of Bylot Island, and examined a few specific topics during the summer. Alternatively, local people have had a high level of familiarity with the species because of the extensive fur trapping era that lasted until the 1980s and through year-round contact with the species. In addition, Inuit from north Baffin Island traditionally lived in camps spread out over vast and flexible territories (Brody 1976, Mary-Rousselière 1985). Local conditions encouraged the use of vast territories, including the spatial distribution of hunted animal populations, the presence of sea ice that facilitated travel, the low local human densities, and fur trading activities that encouraged families to spread over the landscape and make periodic long journeys to trading posts (Brody 1976). Since settlement, the people of Mittimatalik have continued to hunt over a large territory, which was estimated at approximately 96,200 km² in 1991 (Riewe 1991).

Many studies integrating both scientific knowledge and TEK found that TEK generally provided information at more local geographical scales (Table 1). In contrast, our study of the arctic fox found that TEK broadened the spatial context of scientific data. However, as scientific investigation continues and progresses, the degree of overlap in the spatial and temporal coverage of TEK and regional scientific knowledge will likely increase.

The situation is different for the snow goose because scientific research has been conducted on a variety of relevant topics for nearly 20 yr and, although centered on Bylot Island, has involved exploratory studies in other northern regions. Local people are less familiar with geese than with foxes because geese have never been an essential source of food or income. Also, because geese are summer Arctic residents, local observations overlap with active research in the area. Thus there is a high degree of overlap in the spatial and temporal coverage of TEK scientific knowledge regarding Migratory and wintering area research also allows scientists to extend their spatial and temporal knowledge about geese well beyond the reach of TEK, as is the case for most migratory birds. This has obvious implications regarding the selection of likely cases for useful complementarity.

Traditional ecological and scientific knowledge from similar scales

Although our main objective was to document TEK that was complementary to scientific knowledge, there were often overlaps in the spatial and temporal scales of the two types of knowledge. Examples include knowledge about the arrival of red fox in the region, factors that favor the establishment of fox dens, the timing of goose molt and migration, and changes in goose abundance. When overlap in scales exist, comparisons between TEK and scientific knowledge are important to assess confidence in individual conclusions (Huntington et al. 2004a). Agreement was found between TEK and scientific knowledge concerning the arrival of the red fox around Mittimatalik, factors that favor den establishment, and the timing of goose molt and migration. For all these subjects, comparison of the two types of data allowed us to cross-validate information from both sources of knowledge (Fabricius et al. 2006). Regarding red fox arrival, the information from both sources was often very similar; the earliest sighting reported by informants dated back to 1947–1948 and coincided exactly with the year that the first red fox pelt was traded by the Hudson Bay Company in Mittimatalik (Macpherson 1964). These two sources of information, however, may not be independent.

Disagreement between TEK and knowledge was also found with regard to, for example, changes in goose abundance. Scientific surveys performed on Bylot Island document a more than threefold increase in the goose population from 1983 to 1993 (Reed et al. 2002), whereas eight of the 15 informants reported a decline in goose abundance on the island in recent decades. This contradiction is difficult to explain. Scientific surveys have reported a slight decrease in abundance since a local population peak was reached in 1993. Perhaps the overall decrease in goose abundance noted by informants was based on comparisons between present times and the 1993 benchmark. However, many informants reported noticing a decline prior to the 1980s. However, both scientists and TEK experts agree that there is interannual variability in the abundance and distribution of goose nests. Because of the gregarious nature of geese, short-term changes in abundance, which are not to be confounded with long-term trends, are probably highly perceptible in certain sites. Local experts' perceptions of regional abundance may thus be based on observations from very specific sites (Fig. 7). Further exploration of both TEK and scientific knowledge, e.g., survey data dating back 40 yr, is needed to allow an increased understanding of the changes in local goose abundance, and to clarify if these changes have occurred for nesting or brood-rearing geese, whose population sizes seem to vary independently.

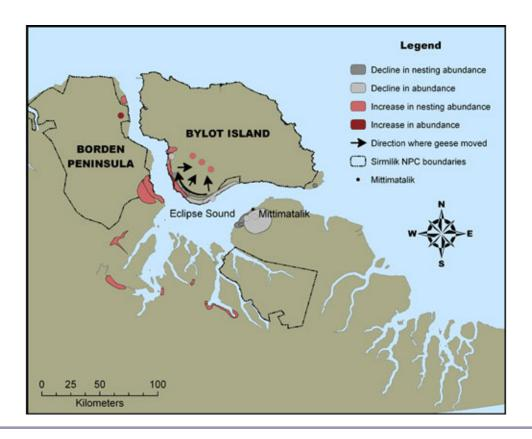
There was a high degree of variability in informants' comments about goose abundance. Variability in the TEK collected on a given subject can emerge from many sources, such as methodological errors related to the choice of informants, errors in interpretation and translation, errors stemming from the recollection of specific facts by informants, a reluctance to reveal sensitive knowledge, or variations in land use between informants (Cutler 1970, Ferguson and Messier 1997, Huntington 2000). The issues of variability and errors while documenting TEK have been discussed in the

literature (Ferguson and Messier 1997, Huntington 2000). Although the credibility of scientific information has also been discussed, the peer review process, though not infallible, ensures a standard of credibility (Huntington et al. 2004*a*).

Throughout this study, we took several measures to minimize sources of error when documenting TEK. These included the careful selection of participants and interpreter (see Ferguson and Messier 1997, Huntington 2000), data validation, and community verification, which is analogous to the scientific (Huntington review et al. 2004a). Nevertheless, variability remained in the comments of informants regarding certain topics, such as changes in goose abundance and the arrival of the red fox. Some of this variability clearly originated from the variable experiential knowledge of local people. For example, the high variability that existed in accounts of the timing of the arrival of red foxes in the Mittimatalik region was not surprising, given the very low density of a species when it first colonizes an area. In the Mittimatalik area, the fact that, until the 1960s, most informants lived in isolated camps spread over a large area could further explain differences in the timing of their first red fox sightings. The age of informants also explained part of the variability, because younger informants believed red foxes had always been around. Variation in reports of goose abundance could be because of perceptions of population abundance based localized on observations at very specific sites that experience natural interannual variation in goose abundance.

Although we had not expected that the topic of geese would be subject to local tensions, documentation of TEK revealed some distrust of goose biologists, who were often blamed for the decline in goose abundance or change in their distribution (Table 2). Many interviewees stated that geese are easily upset and prefer quiet places, and thus have moved away from the sound of helicopters and research activities such as collaring, i.e., marking geese with individually coded plastic neck collars. Similar comments were expressed by Yup'ik elders from southwestern Alaska, who associated a decline in black brant goose (Branta bernicla nigricans) populations with the presence of biologists (Fienup-Riordan 1999). Fienup-Riordan (1999) highlighted the difference between the Yup'ik elders' view of geese as sentient beings and the non-native view of geese as study subjects. She also illustrated the resentment local people felt toward nonlocal control

Fig. 7. Changes in the abundance and distribution of greater snow geese (*Chen caerulescens atlantica*), as reported by the local experts from Mittimatalik, Nunavut, Canada, interviewed in this study. The temporal scale includes knowledge dating back to the 1940s, and the spatial scale is Bylot Island and the northern part of adjacent Baffin Island. Black arrows indicate the movements of geese toward higher ground and the western side of the south plain of Bylot Island.



over resources, and the difficulty that wildlife managers can have in accommodating traditional beliefs within conservation objectives. interviews opened the door for some informants to express their bitterness toward biologists. This resentment toward outside researchers might help explain why some hunters were reluctant or refused to participate in our interviews. We do not think that those who participated biased our results because of these existing tensions, but we cannot verify this. 2002, goose biologists and representatives have annually met to discuss and participate in the co-management process of Sirmilik NPC. Since 2005, biologists have also organized annual workshops in Mittimatalik to present their research and discuss their results with the community. During these meetings, goose biologists have presented their survey results, which

show an increase in goose abundance, and their view that the research process does not have adverse impacts on geese (G. Gauthier, *personal communication*). These presentations have not entirely changed the unfavorable perception many local people have of the goose research program. According to Fienup-Riordan (1999), education of local people without their total collaboration may "ring hollow to local ears." Further exploration of this issue is needed.

Implications for resource management and future research

Collecting TEK by focusing on information complementary to scientific knowledge has helped us to identify several areas of convergence between TEK and current scientific knowledge (see Riedlinger and Berkes 2001). First, TEK provided spatial and temporal viewpoints that scientific knowledge lacked. Second, TEK provided several new insights into ecological understanding and exposed new research opportunities that we think would have gone unnoticed had we collected TEK and compared it with scientific observations at similar scales. The major drawback of focusing on complementarities, however, is that it decreases the possibility for the cross-validation of knowledge.

We have attempted to combine TEK and scientific knowledge from a strictly factual ecological standpoint. However, TEK also comprises values, ethics, and epistemologies that are essential to the management of natural resources (Usher 2000, Houde 2007). This perhaps represents the most important area of complementarity with scientific knowledge. If this is accepted, then the factual aspect of TEK, which is easier to explore (Houde 2007), can be viewed as a starting point from which communication and shared trust can be built (Berkes et al. 2006). For this reason, our research process was not seen as a one-way transfer of knowledge (Fabricius et al. 2006). Rather, it was another step toward mutual understanding among the local population, scientists, and Parks Canada staff that will hopefully strengthen the relationships that link these three primary participants in the management of local natural resources.

Currently, arctic foxes and geese are not subject to active wildlife management in the Mittimatalik region. Therefore, it is difficult to evaluate how theory would influence practice in regard to integrating TEK and scientific knowledge for the management of these resources. Given the ecological importance of these two species in the recently created Sirmilik NPC, the early articulation of TEK and scientific knowledge will hopefully smooth the integration process when joint management decisions need to be made.

CONCLUSIONS

We have shown that, when investigating factual ecological knowledge, the degree of complementarity between TEK and ecological science largely depended on the spatial and temporal scales from which each type of knowledge was derived. Complementarity was greater for knowledge of arctic fox ecology than for greater snow goose

ecology. This difference between the two species was likely generated by three factors that influenced the degree of overlap between the spatial and temporal scales of observations forming the basis of TEK vs. scientific knowledge. These three factors include the history of local scientific investigations, the type of interaction between local experts and the species, and the natural history characteristics of each species. We conclude that future complementarity research could more efficiently select cases based on a priori examination of the temporal and spatial scales of both types of knowledge.

To gain the most benefits from complementarity, a strategic cycling between the collection of TEK and the acquisition of scientific knowledge could be organized to enhance our overall knowledge about the ecology of a given wildlife population. For example, TEK collected during this study expanded our knowledge about the ecology of the regional fox population by providing evidence that local arctic foxes use both the tundra and sea ice in winter. This was not documented by scientists working locally. However, since this study was performed, some Bylot Island foxes have been fitted with satellite transmitters (D. Berteaux, unpublished data). The scientific knowledge provided by satellite data was congruent with TEK. The satellite data also showed how individual foxes use terrestrial and marine habitats throughout the winter, knowledge that is largely inaccessible to local experts, who cannot easily differentiate between individual foxes seen at different locations. In contrast, satellite data cannot provide behavioral or dietary information. Local experts could help interpret satellite data using TEK, leading to further novel research projects that may, in turn, again benefit from collecting additional TEK. If designed strategically, this cycle of enquiry can help overall knowledge grow more quickly than can the input of either local hunters or scientists alone. Furthermore, the involvement of local experts in all stages of the cycle can increase the likelihood that research will address topics that are locally relevant and that results will be transferred to local communities. If designed collaboratively, this partnership may also help strengthen mutual understanding between scientists and local inhabitants.

At a time when TEK research is still looking for novel approaches for the integration of various types of knowledge, we believe that understanding the scales at which TEK and scientific observations operate is vital, and that bridging both scales and knowledge types (see Berkes et al. 2006) will maximize the benefits from the articulation of TEK and scientific knowledge.

Responses to this article can be read online at: http://www.ecologyandsociety.org/vol14/iss2/art19/ responses/

Acknowledgments:

We acknowledge with sincere regards the elders and hunters who shared their knowledge throughout the project: M. Akomalik, T. Aksarjuq, H. Kadloo, A. J. Katsak, I. Katsak, G. Kilukishak, M. Koonark, B. Koonoo, J. Koonoo, R. Koonoo, A. Mucktar, T. Mucktar, C. Nutarak, T. Nutarariag, E. Ootoova, E. Panipakoocho, J. Peterlossie, P. A. Peterlossie, M. Qaunaq, P. Sangoya, and R. Sangoya. The authors are also grateful to T. Arnakallak, L. Pewatoalook, E. Pewatoalook, I. Quasa, L. Quasa, S. Elverum, and L. Ootova for translation and/or assistance, as well as to the community of Mittimatalik, the Mittimatalik Inuit Knowledge Working Group, the Nunavut Field Unit of Parks Canada, and the staff from Sirmilik NPC who kindly supported the project. Comments from Kenneth F. Abraham, Fikret Berkes, Matthew R. Evans, Marie Fast, Lorraine Goyette, Austin Reed, Gilles Gauthier, and two anonymous reviewers considerably improved the quality of the manuscript. Funding was provided by Parks Canada; FQRNT (Quebec government); the Northern Ecosystem Initiative (Environment Canada); the Nunavut Wildlife Management Board; the Canada Network of Centers of Excellence ArcticNet; NSERC; the Canada Research Chair Program, the Université du Québec à Rimouski, Centre d'études nordiques; the Department of Culture, Language, Elders and Youth (Government of Nunavut); and the Polar Continental Shelf Project. This is publication no. 02009 of the Polar Continental Shelf Project. Seven elders who participated to this project passed away before this paper was published. We dedicate our work to their memory.

LITERATURE CITED

Abraham, K. F. 1980. Moult migration of lesser snow geese. *Wildfowl* **31**:89-93.

Agrawal, A. 1995. Dismantling the divide between indigenous and scientific knowledge. *Development and Change* **26**:413-439.

Angerbjörn, A., P. Hersteinsson, K. Liden, and E. Nelson. 1994. Dietary variation in arctic foxes (*Alopex lagopus*): an analysis of stable carbon isotopes. *Oecologia* **99**:226-232.

Aswani, S., and R. J. Hamilton. 2004. Integrating indigenous ecological knowledge and customary sea tenure with marine and social science for conservation of bumphead parrotfish (*Bolbometopon muricatum*) in the Roviana Lagoon, Solomon Islands. *Environmental Conservation* **31**:69-83.

Bart, D. 2006. Integrating local ecological knowledge and manipulative experiments to find the causes of environmental change. *Frontiers in Ecology and the Environment* **4**:541-546.

Bergmann, A., H. Hinz, R. E. Blyth, M. J. Kaiser, S. I. Rogers, and M. Armstrong. 2004. Using knowledge from fishers and fisheries scientists to identify possible groundfish "essential fish habitats." *Fisheries Research* **66**:373-379.

Berkes, F. 2008. Sacred ecology: traditional ecological knowledge and resource management. Second edition. Routledge, New York, New York, USA.

Berkes, F., and C. Folke, editors. 1998. Linking social and ecological systems: management practices and social mechanisms for building resilience. Cambridge University Press, Cambridge, UK.

Berkes, F., W. V. Reid, T. J. Wilbanks, and D. Capistrano. 2006. Bridging scales and knowledge systems. Pages 315-331 in W. V. Reid, F. Berkes, T. J. Wilbanks, and D. Capistrano, editors. Bridging scales and knowledge systems: concepts and applications in ecosystem assessment. Island Press, Washington, D.C., USA.

Bêty, J., G. Gauthier, and J. F. Giroux. 2003. Body condition, migration, and timing of reproduction in snow geese: a test of the condition-dependent model

- of optimal clutch size. *American Naturalist* **162**:110-121.
- **Bêty, J., G. Gauthier, E. Korpimaki, and J. F. Giroux.** 2002. Shared predators and indirect trophic interactions: lemming cycles and arctic-nesting geese. *Journal of Animal Ecology* **71**:88-98.
- **Blouin, F.** 1996. Suivi de la migration automnale de la grande oie blanche à l'aide de la télémétrie par satellite. Dissertation. Université du Québec à Montréal, Montreal, Quebec, Canada.
- **Brody, H.** 1976. Inuit land use in North Baffin Island and northern Foxe Basin. Pages 153-172 in M. M. R. Freeman, editor. *Inuit land use and occupancy project. Volume 3*. Department of Indian and Northern Affairs, Ottawa, Ontario, Canada.
- **Chirkova, A. F.** 1968. The relationship between arctic fox and red fox in the far North. *Problems of the North* **11**:111-113.
- **Creswell, J. W.** 1998. Qualitative inquiry and research design: choosing among five traditions. Sage, Thousand Oaks, California, USA.
- **Cutler, W., III.** 1970. Accuracy in oral history interviewing. *Historical Methods Newsletter* **3**:1-7.
- **Eide, N. E., P. M. Eid, P. Prestrud, and J. E. Swenson.** 2005. Dietary responses of arctic foxes *Alopex lagopus* to changing prey availability across an Arctic landscape. *Wildlife Biology* **11**:109-121.
- **Environment Canada.** 2005. *Terrestrial ecozones of Canada*. Available online at: http://www.ec.gc.ca/soer-ree/English/Framework/Nardesc/canada e.cfm? StrPrint=true&.
- Fabricius, C., R. Scholes, and G. Cundill. 2006. Mobilizing knowledge for integrated ecosystem assessments. Pages 165-182 in W. V. Reid, F. Berkes, T. J. Wilbanks, and D. Capistrano, editors. Bridging scales and knowledge systems: concepts and applications in ecosystem assessment. Island Press, Washington, D.C., USA.
- **Fay, F. H., and R. O. Stephenson.** 1989. Annual, seasonal, and habitat-related variation in feeding-habits of the arctic fox (*Alopex-Lagopus*) on St-Lawrence-Island, Bering Sea. *Canadian Journal of Zoology* **67**:1986-1994.

- **Ferguson, M. A. D., and F. Messier.** 1997. Collection and analysis of traditional ecological knowledge about a population of Arctic tundra caribou. *Arctic* **50**:17-28.
- **Ferguson, M. A. D., R. G. Williamson, and F. Messier.** 1998. Inuit knowledge of long-term changes in a population of Arctic tundra caribou. *Arctic* **51**:201-219.
- **Fienup-Riordan, A.** 1999. Yagulget qaillun pilartat (what the birds do): Yup'ik Eskimo understanding of geese and those who study them. *Arctic* **52**:1-22.
- Fraser, D. J., T. Coon, M. R. Prince, R. Dion, and L. Bernatchez. 2006. Integrating traditional and evolutionary knowledge in biodiversity conservation: a population level case study. *Ecology and Society* 11(2): 4. [online] URL: http://www.ecologyandsociety.org/vol11/iss2/art4/.
- **Furgal, C. M., S. Innes, and K. M. Kovacs.** 1996. Characteristics of ringed seal, *Phoca hispida*, subnivean structures and breeding habitat and their effects on predation. *Canadian Journal of Zoology* **74**:858-874.
- Gagnon, C.-A. 2007. Complémentarité entre savoir écologique inuit et connaissances scientifiques: le cas de l'écologie du renard arctique, du renard roux et de la grande oie des neiges dans la région de Mittimatalik, Nunavut, Canada. Dissertation. Université du Québec à Rimouski, Rimouski, Quebec, Canada. Available online at: http://wer.uqar.qc.ca/chaires/chairedb/documents/M.Sc.Gagnon2007.pdf.
- Gagnon, C.-A., and D. Berteaux. 2006. Integrating traditional and scientific knowledge: management of Canada's national parks. Pages 209-221 in R. Riewe and J. Oakes, editors. Climate change: integrating traditional and scientific knowledge. Aboriginal Issues Press, Winnipeg, Manitoba, Canada.
- Gagnon, C.-A., M.-C. Cadieux, G. Gauthier, E. Lévesque, A. Reed, and D. Berteaux. 2004. Analyses and reporting on 15 years of biological monitoring from Bylot Island, Sirmilik National Park of Canada. Université Laval, Quebec City, Quebec, Canada.
- Gauthier, G., L. Rochefort, and A. Reed. 1996. The exploitation of wetland ecosystems by

- herbivores on Bylot Island. *Geoscience Canada* **23**:253-259.
- Gilchrist, G., J. Heath, L. Arragutainaq, G. Robertson, K. Allard, S. Gilliland, and M. Mallory. 2006. Combining scientific and local knowledge to study common eider ducks wintering in Hudson Bay. Pages 189-201 in R. Riewe and J. Oakes, editors. Climate change: integrating traditional and scientific knowledge. Aboriginal Issues Press, Winnipeg, Manitoba, Canada.
- Gilchrist, G., M. Mallory, and F. Merkel. 2005. Can local ecological knowledge contribute to wildlife management? Case studies of migratory birds. *Ecology and Society* **10**(1): 20. [online] URL: http://www.ecologyandsociety.org/vol10/iss1/art20/
- **Grenier, L.** 1998. Connaissances indigènes et recherche: un guide à l'intention des chercheurs. International Development Research Centre, Ottawa, Ontario, Canada.
- **Hammill, M. O., and T. G. Smith.** 1991. The role of predation in the ecology of the ringed seal in Barrow Strait, Northwest Territories, Canada. *Marine Mammal Science* **7**:123-135.
- **Houde, N.** 2007. The six faces of traditional ecological knowledge: challenges and opportunities for Canadian co-management arrangements. *Ecology and Society* **12**(2): 34. [online] URL: http://www.ecologyandsociety.org/vol12/iss2/art34/.
- **Huntington, H. P.** 1998. Observation on the utility of the semi-directive interview for documenting traditional ecological knowledge. *Arctic* **51**:237-242.
- **Huntington, H. P.** 2000. Using traditional ecological knowledge in science: methods and applications. *Ecological Applications* **10**:1270-1274.
- Huntington, H. P., T. Callaghan, S. Fox, and I. Krupnik. 2004a. Matching traditional and scientific observations to detect environmental change: a discussion on Arctic terrestrial ecosystems. *Ambio* 13 (Special Report):18-23.
- **Huntington, H. P., R. S. Suydam, and D. H. Rosenberg.** 2004*b*. Traditional knowledge and satellite tracking as complementary approaches to ecological understanding. *Environmental Conservation* **31**:177-180.

- Inuit Knowledge Project. 2009. Using Inuit knowledge in management, research and monitoring of Nunavut national parks. Available online at: http://www.lecol-ck.ca/index.php?pid=10
- **Johnson, M., editor.** 1992. *Lore: capturing traditional environmental knowledge.* Dene Cultural Institute and International Development Research Centre, Ottawa, Ontario, Canada.
- Kempf, C., X. Harmel, B. Sittler, and A. Piantanida, editors. 1978. Notes géomorphologiques, ornithologiques et mammalogiques sur l'île Bylot et la région de Pond Inlet, Canada. Rapport d'expédition 1977. Groupe de recherche en écologie arctique, Scheltigheim, France.
- **Levin, S. A.** 1992. The problem of pattern and scale in ecology. *Ecology* **73**:1943-1967.
- **Levin, S. A.** 2000. Multiple scales and the maintenance of biodiversity. *Ecosystems* **3**:498-506.
- **Lyver, P. O. B.** 2002. Use of traditional knowledge by Rakiura Maori to guide sooty shearwater harvests. *Wildlife Society Bulletin* **30**:29-40.
- **Macpherson, A. H.** 1964. A northward range extension of the red fox in the eastern canadian Arctic. *Journal of Mammalogy* **45**:138-140.
- Mallory, M. L., H. G. Gilchrist, A. J. Fontaine, and J. A. Akearok. 2003. Local ecological knowledge of ivory gull declines in Arctic Canada. *Arctic* **56**:293-298.
- **Mary-Rousselière**, **G.** 1985. Factors affecting human occupation of the land in the Pond Inlet region from prehistoric to contemporary time. *Eskimo* **41**:8-24.
- **Mauro, F., and P. D. Hardison.** 2000. Traditional knowledge of indigenous and local communities: international debate and policy initiatives. *Ecological Applications* **10**:1263-1269.
- Miles, M. B., and M. A. Huberman. 2003. *Analyse de données qualitatives*. Série Méthodes en sciences humaines. De Boeck, Brussells, Belgium.
- Moller, H., F. Berkes, P. O. Lyver, and M. Kislalioglu. 2004. Combining science and

- traditional ecological knowledge: monitoring populations for co-management. *Ecology and Society* **9**(3): 2. [online] URL: http://www.ecologyandsociety.org/vol9/iss3/art2/.
- Mowbray, T. B., F. Cooke, and B. Ganter. 2000. Snow goose (*Chen caerulescens*). *In A. Poole*, editor. *The Birds of North America Online*. Cornell Laboratory of Ornithology, Ithaca, New York, USA.
- **Nadasdy, P.** 2003. Reevaluating the comanagement success story. *Arctic* **56**:367-380.
- **Nakashima, D. J.** 1991. The ecological knowledge of Belcher Island Inuit: a traditional basis for contemporary wildlife co-management. Dissertation. McGill University, Montreal, Quebec, Canada.
- Neis, B., D. C. Schneider, L. Felt, R. L. Haedrich, J. Fischer, and J. A. Hutchings. 1999. Fisheries assessment: What can be learned from interviewing resource users? *Canadian Journal of Fisheries and Aquatic Sciences* **56**:1949-1963.
- Priest, H., and P. J. Usher. 2004. Final report of the Nunavut wildlife harvest study. Nunavut Wildlife Management Board, Iqaluit, Nunavut, Canada. Available online at: http://www.nwmb.com/english/resources/harvest_study/NWHS%202004%20Report.pdf.
- Reed, A., J.-F. Giroux, and G. Gauthier. 1998. Population size, productivity, harvest, and distribution. Pages 5-31 in D. J. Batt, editor. *The greater snow goose: report of the Arctic Goose Habitat Working Group*. Arctic Goose Joint Venture Special Publication. U.S. Fish and Wildlife Service, Washington, D.C., USA, and Canadian Wildlife Service, Ottawa, Ontario, Canada.
- **Reed, A., R. J. Hughes, and H. Boyd.** 2002. Patterns of distribution and abundance of greater snow geese on Bylot Island, Nunavut, Canada, 1983-1998. *Wildfowl* **53**:53-65.
- Reed, E. T., J. Bety, J. Mainguy, G. Gauthier, and J. F. Giroux. 2003. Molt migration in relation to breeding success in greater snow geese. *Arctic* 56:76-81.
- **Reed, E. T., G. Gauthier, and J. F. Giroux.** 2004. Effects of spring conditions on breeding propensity of greater snow goose females. *Animal Biodiversity and Conservation* **27**:35-46.

- **Riedlinger, D., and F. Berkes.** 2001. Contributions of traditional knowledge to understanding climate change in the Canadian Arctic. *Polar Record* **37**:315-328.
- **Riewe, R.** 1991. Inuit use of the sea ice. *Arctic and Alpine Research* **23**:3-10.
- **Riewe, R., editor.** 1992. *Nunavut atlas*. Canadian Circumpolar Institute and the Tungavik Federation of Nunavut, Edmonton, Alberta, Canada.
- **Robertson, H. A., and T. K. McGee.** 2003. Applying local knowledge: the contribution of oral history to wetland rehabilitation at Kanyapella Basin, Australia. *Journal of Environmental Management* **69**:275-287.
- **Robinson, D. B.** 2005. Fur trade. Pages 689-693 in M. Nuttall, editor. *Encyclopedia of the Arctic*. Routledge, New York, New York, USA.
- **Roth, J. D.** 2002. Temporal variability in arctic fox diet as reflected in stable-carbon isotopes; the importance of sea ice. *Oecologia* **133**:70-77.
- **Roth, J. D.** 2003. Variability in marine resources affects arctic fox population dynamics. *Journal of Animal Ecology* **72**:668-676.
- **Smith, T. G.** 1976. Predation of ringed seal pups (*Phoca hispida*) by the arctic fox (*Alopex lagopus*). *Canadian Journal of Zoology* **54**:1610-1616.
- **Stevenson, M. G.** 1996. Indigenous knowledge in environmental assessment. *Arctic* **49**:278-291.
- **Szor, G., D. Berteaux, and G. Gauthier.** 2008. Finding the right home: distribution of food resources and terrain characteristics influence selection of denning sites and reproductive dens in arctic foxes. *Polar Biology* **31**:351-362.
- **Turner, N. J., M. B. Ignace, and R. Ignace.** 2000. Traditional ecological knowledge and wisdom of aboriginal peoples in British Columbia. *Ecological Applications* **10**:1275-1287.
- **Usher, P. J.** 2000. Traditional ecological knowledge in environmental assessment and management. *Arctic* **53**:183-193.
- **Wiens, J. A.** 1989. Spatial scaling in ecology. *Functional Ecology* **3**:385-397.

Wilbanks, T. J. 2006. How scale matters: some concepts and findings. Pages 21-35 in W. V. Reid, F. Berkes, T. J. Wilbanks, and D. Capistrano, editors. *Bridging scales and knowledge systems: concepts and applications in ecosystem assessment.* Island Press, Washington, D.C., USA.

APPENDIX 1. Detailed discussion of the international scientific literature concerning the winter feeding ecology and distribution of arctic foxes (*Vulpes lagopus*), the relationship between arctic and red foxes (*Vulpes vulpes*), as well as the molting cycle, migration pattern and distribution and abundance of greater snow geese (*Chen caerulescens atlantica*). Since Bylot Island is a very important study site for the latter species, most literature reviewed pertains to the area of Mittimatalik, although references to other areas are also mentioned.

Arctic fox (Vulpes lagopus)

Winter feeding ecology and distribution

Arctic fox have a varied diet, opportunistically feeding on a variety of available food sources during the winter. Lemmings (*Dicrostonyx* and *Lemmus* spp.) and voles (*Microtus*) are the primary prey of arctic foxes occupying inland habitats (Macpherson 1964, Angerbjörn et al. 1999, Elmhagen et al. 2000). In winters with low small mammal abundance, or where rodents are mostly inexistent (e.g., Svalbard), arctic foxes feed on caribou carrion, arctic hares, ptarmigan, stored eggs (Macpherson 1964, Chesemore 1968, Fay and Stephenson 1989, Eide et al. 2005) or increase their consumption of marine food sources (Roth 2002). In areas close to human settlements, arctic foxes may also feed on garbage and sheep to complement their winter diet (Kapel 1999).

In coastal areas, the winter diet of arctic foxes consists mostly of sea mammal carrion, invertebrates, seaweed, shellfish and fish (Garrott and Eberhardt 1987, Fay and Stephenson 1989, Kapel 1999). Where bird colonies are found, arctic foxes may also feed on birds and eggs cached during summer (Fay and Stephenson 1989, Sklepkovych and Montevecchi 1996, Bantle and Alisauskas 1998). Arctic foxes have also been reported to follow polar bears on the sea ice to scavenge on the remains of kills (Hiruki and Stirling 1989, Roth 2002). During the late winter and spring, arctic foxes prey on ringed seal pups by entering their subnivean birth lairs (Smith 1976), a behaviour that has been observed in various sites across the Canadian Arctic (Smith 1976, Hammill and Smith 1991, Furgal et al. 1996), Alaska (Burns and Frost 1988, cited in Hammill and Smith 1991) and Spitzbergen (Lydersen and Gjertz 1987). Seal pups may therefore constitute an important food source for arctic foxes (Hiruki and Stirling 1989, Smith 1976), although predation rates vary both annually and regionally (Furgal et al. 1996). Furgal et al. (1996) recorded that at Admiralty Inlet, around 250 km west of Mittimatalik, arctic foxes were responsible for less than 1 % of all seal pup kills in the only year (over three) they recorded successful predation by arctic foxes.

Differences in the ecology of arctic foxes residing in coastal versus inland areas have been documented in Alaska, Svalbard, Iceland and Greenland (Chesemore 1967, Fay and Stephenson 1989, Angerbjörn et al. 1994, Eide et al. 2005). In Greenland, Braestrup (1941) suggested that fox populations were divided into non-rodent eating foxes, mainly the blue color phase and found in coastal areas, and the rodent eating foxes, more frequently the white phase and inhabiting inland areas. On a large scale (i.e., comparing

populations across countries), differences in feeding habits have been measured (Angerbjörn et al. 1994) between inland and coastal foxes. At a smaller scale, two distinctive summer feeding strategies have been documented in areas where arctic foxes occupying coastal areas have access to seabird cliffs (Fay and Stephenson 1989, Angerbjörn et al. 1994, Eide et al. 2005). It has been suggested that the two foraging options, one terrestrial and one marine, may also be adopted by different segments of an arctic fox population during the winter (Roth 2002), although this was not demonstrated.

Winter food may be a limiting factor for arctic foxes (Eide et al. 2005); it may regulate reproductive output (Angerbjörn et al. 1991, Elmhagen et al. 2000) and winter malnourishment can cause mortality (Macpherson 1964). Arctic fox may stay close to shorelines as they provide a variety of food sources throughout the year (West and Rudd 1983, cited in Garrot and Eberhardt 1987). In Alaska, foxes occupying inland areas have been observed to move towards the coast and sea ice during the fall, returning to inland denning sites in spring; however, in some inland areas arctic foxes may remain in their summer range throughout the winter (Eberhardt et al. 1983). Winter food shortages associated with severe rodent declines are also believed to stimulate fox movements or dispersal, and arctic foxes have been documented to have traveled hundreds to thousands of kilometers (Chesemore 1968, Wrigley and Hatch 1976, Eberhardt 1978).

Relationship between arctic and red foxes

Over the last century, a northward expansion in the distribution of the red fox has been observed in North America, Europe and Eurasia (Macpherson 1964, Chirkova 1968). Coinciding with this northward spread of the red fox, the arctic fox has shown a reduction in abundance and distribution throughout its circumpolar range (Chirkova 1968, Angerbjörn et al. 1994), and currently the distribution of these species overlaps extensively (Angerbjörn et al. 1994). Due to their larger size and increased aggression, the red fox tends to outcompete the arctic fox for resources (Rudzinski et al. 1982, Korhonen et al. 1997), and can even be its predator (Hersteinsson et al. 1989). Red foxes may also exclude arctic foxes from highly productive feeding habitats (Elmhagen et al. 2002). When selecting denning sites, arctic foxes tend to avoid areas occupied by red foxes (Tannerfeldt and Angerbjörn 1998). It has been suggested that red foxes may gradually limit the southern distribution of the arctic fox (Angerbjörn et al. 1994). Currently in North America, the possible impacts of the red foxes' northward expansion on arctic fox populations have not been studied (Szor et al. 2008).

Locations and characteristics of arctic and red fox denning areas

From 2003 to 2005, research has been performed on the south plain of Bylot Island to identify the characteristics used by arctic foxes when selecting reproductive and non-reproductive dens (Szor et al. 2008). During an extensive survey performed in summer 2003, 83 arctic fox dens were identified in a study area of approximately 425 km². Analyses of local environmental characteristics of the 83 dens revealed that dens were usually excavated on mounds or steep slopes, most often southerly exposed, in the proximity of streams and on a sandy substrate (Szor et al. 2008). Dens were also preferentially located at sites with high ground temperature, high depth to permafrost and

low snow cover in spring (Szor et al. 2008). Of the 83 dens identified, 27 were used at least once as reproductive dens between 2003 and 2005 (Szor et al. 2008). Resource selection analysis applied to the reproductive dens revealed that proximity to food resources positively influenced the selection of reproductive dens, while proximity to neighbouring dens negatively influenced likelihood of use as a reproductive den (Szor et al. 2008).

Similar characteristics of arctic fox dens have also been found in other arctic regions (Szor et al. 2008). In Svalbard, Eide et al. (2001) showed that dens were more generally located in moderately rugged terrain, likely due to higher ground temperature and early snowmelt. Selection of south-facing slopes for den sites by arctic foxes has similarly occurred due to warmer microclimate and earlier melting of snow and permafrost (Chesemore 1969, Garrott et al. 1983, Prestrud 1992). In the Canadian Arctic, Macpherson (1969) observed that arctic fox seemed to prefer to build dens on sandy and well drained soil, as well as in sites overlooking large valleys or river flats. High ground temperatures, low snow cover and depth to permafrost were also identified as being preferred by arctic foxes when selecting denning sites (Prestrud 1992, Smits et al. 1988, Chesemore 1969). Tannerfeldt et al. (2002) showed that arctic fox also tend to avoid areas with red fox when selecting breeding dens.

Greater snow goose (Chen caerulescens atlantica)

Molting cycle

There is no published quantitative data regarding timing of molt for breeding, non-breeding, and failed-nesting snow geese on Bylot Island. Based on unpublished observations and studies performed elsewhere, nesting geese start to molt two to three weeks after goslings have hatched (G. Gauthier, personal communication, Mowbray et al. 2000) and lasts for about three weeks (Mowbray et al. 2000). Based on the average hatching date of 9 July for geese breeding on Bylot Island (Gagnon et al. 2004), breeding geese should start to molt around 31 July, regaining their flight around 20 August. However, this depends on the timing of reproduction, which varies annually (Bêty et al. 2003). Data are available that could allow quantifying the molt timing of adult geese breeding on Bylot Island more precisely. Indeed, measures of the 9th primary feathers taken while banding geese each August, combined with information on feather growth, could allow to quantifying when feather growth was initiated and when it would cease; but deriving this information would take time and has not yet been performed (G. Gauthier, *personal communication*).

Data on radio-collared non-breeding and failed-nesting female snow geese revealed that around 90% of tracked birds departed Bylot Island between the end of June and the middle of July to molt at other locations (Reed et al. 2003). There are few large water bodies providing protection against predators on Bylot Island (Reed et al. 2003). Large concentrations of molting geese (most of which were non-breeders or failed nesters) were observed in 1993, 2006, 2007 and 2008 in an area located about 200 km south of Bylot

Island, encompassing several large lakes (A. Reed and M. R. Evans, *personal communication*). Although this area is along the spring migratory path of geese that nest on Bylot Island (see below), it is not known whether these molting birds came from Bylot Island of not (G. Gauthier, *personal communication*).

Approximately 700 geese were observed molting on Bylot Island on 15 July 1999 (Reed et al. 2003). No breeding females were observed to have started molting at that time, therefore the authors suggested that these geese were likely non-breeders or failed nesters. The authors also reported that 5 non-breeding radio-collared females molted on Bylot Island and had completed their molt between 31 July and 8 August. This pattern of non-breeding geese molting earlier than the breeders has been mentioned elsewhere in the literature (Mowbray et al. 2000).

Migration pattern

For geese nesting in the High Arctic, the only scientific information available regarding the timing of the fall migration and migration routes is based on five reproductive geese tracked by satellite telemetry from their breeding ground on Bylot Island to their wintering grounds on the Atlantic U.S.A. coast (G. Gauthier, *personal communication*). The tracked birds left Bylot Island between 28 August and 3 September and spent a few days on the north coast of Baffin Island (nearby Milne Inlet) (Blouin 1996). From there, the geese appeared to have made a direct flight across Foxe Basin until they reached the Ungava Peninsula where they spent nearly a month; they then flew inland over the boreal forest and reached their staging area in the St-Lawrence estuary in early to mid October, then left for their wintering grounds in New Jersey and Delaware (Mowbray et al. 2000). Surveys performed in the North Baffin area in summer 2006, 2007 and 2008 suggest that during the spring migrations, the area of Steen Bay, along north Foxe Basin (around 250 km south of Bylot Island), may be an important stopover for geese migrating to Bylot Island (M. R. Evans, *personal communication*).

Trends in population numbers and distribution

Spring surveys conducted at staging areas in the St-Lawrence estuary (Québec, Canada) show a pronounced increased in the greater snow goose population (Reed et al. 1998), from < 40,000 birds in the mid 1960s to nearly 700,000 birds in 1997 (Reed et al. 1998). The primary cause of this population expansion is thought to be due to extensive use of agricultural food resources during the winter, thus increasing survival rates of adults and yearling geese (Gauthier et al. 2005).

Starting in 1983, surveys were performed at five-year intervals during the brood-rearing period on Bylot Island (late July). These surveys also show an increase in the number of geese present on Bylot Island, with the number of adult geese increasing from 25,500 in 1983 to 69,500 in 1993, a year of exceptional reproductive success. The estimated adult population size has declined slightly over that last 10 years, with 60,700 in 1998 (Reed et al. 2002) and 47,800 adult geese estimated in 2003 (J. Lefebvre, *unpublished data*). The same trend has been observed for goslings. Their numbers increased from 26,500 to 86,500 from 1983-1993 and then decreased to 59,100 and 58,000 in 1998 and 2003,

respectively (Reed et al. 2002, J. Lefebvre, *unpublished data*). Failed-nesters and non-nesting geese are reported to leave Bylot Island prior late July (Reed et al. 2003), and therefore would not influence these population estimates. Therefore, variations in the number of geese spending the summer on Bylot Island is likely strongly influenced by their breeding success, which in turn is dictated by spring climatic conditions (Reed et al. 2004) and predator pressure (Bêty et al. 2002).

As the population increased on Bylot, brood densities and distribution of snow geese has varied on the island. The average brood density in 1983 was 5 broods/km², increasing three fold to reach 17 broods/km² in 1993 and decline to 12 brood/km² in 1998 and 2003. During seasons with fewer breeding females (1983 and 1988), broods were distributed among a few areas of high and moderate brood densities and one large area of low density (Reed et al. 2002). As the number of geese increased, areas of high to moderate densities expanded, increasing brood densities within areas which had previously low densities (mostly located on upland sites) (Reed et al. 2002).

During the last 20 years of extensive scientific research performed on Bylot Island, there has been no evidence of consistent changes in the location of greater snow goose nesting sites (G. Gauthier, *personal communication*). Although in some years the distribution of nesting geese has changed, this was likely due to very late spring snow melts or the presence of many nesting snowy owls (*Bubo scandiacus*), with whom geese nest near in peak lemming years. These changes in distribution were always short-lived (one year), and geese resumed their normal nesting pattern in the following year. However, some unpublished information dating back almost 40 years is presently being reanalyzed, and may show some changes over this longer period (A. Reed, *personal communication*). There is no information available regarding changes in numbers and distribution of greater snow geese elsewhere in the Arctic.

LITERATURE CITED

- **Angerbjörn, A., B. Arvidson, E. Noren, and L. Stromgren.** 1991. The effect of winter food on reproduction in the arctic fox, *Alopex lagopus*: a field experiment. *Journal of Animal Ecology* **60**:705-714.
- **Angerbjörn, A., P. Hersteinsson, K. Liden, and E. Nelson.** 1994. Dietary variation in arctic foxes (*Alopex lagopus*): an analysis of stable carbon isotopes. *Oecologia* **99**:226-232.
- **Angerbjörn, A., M. Tannerfeldt, and S. Erlinge.** 1999. Predator-prey relationships: arctic foxes and lemmings. *Journal of Animal Ecology* **68**:34-49.
- **Bantle, J. L., and R. T. Alisauskas.** 1998. Spatial and temporal patterns in arctic fox diets at a large goose colony. *Arctic* **51**:231-236.
- **Bêty, J., G. Gauthier, and J.-F. Giroux.** 2003. Body condition, migration, and timing of reproduction in snow geese: A test of the condition-dependent model of optimal clutch size. *American Naturalist* **162**:110-121.
- **Bêty, J., G. Gauthier, E. Korpimaki, and J. -F. Giroux.** 2002. Shared predators and indirect trophic interactions: lemming cycles and arctic-nesting geese. *Journal of Animal Ecology* **71**:88-98.
- **Blouin, F.** 1996. Suivi de la migration automnale de la grande oie blanche à l'aide de la télémétrie par satellite. Dissertation. Université du Québec à Montréal, Montréal, Québec, Canada.
- **Braestrup, F. W.** 1941. A study on the arctic fox in Greenland, immigrations fluctuations in numbers based mainly on trading statistics. *Meddelelser om Grønland* **131**:1-101.
- **Chesemore, D. L.** 1967. *Ecology of the arctic fox in northern and western Alaska*. Dissertation. University of Alaska, Fairbanks, Alaska, USA.
- **Chesemore, D. L.** 1968. Distribution and movements of white foxes in northern and western Alaska. *Canadian Journal of Zoology* **46**:849-854.
- **Chesemore, D. L.** 1969. Den ecology of the Arctic fox in northern Alaska. *Canadian Journal of Zoology* **47**:121-129.
- **Chirkova**, **A. F.** 1968. The relationship between arctic fox and red fox in the far North. *Problems of the North* **11**:111-113.
- **Eberhardt, L. E.** 1978. Long-distance movements of arctic foxes tagged in northern Alaska. *Canadian Field-Naturalist* **92**:386-389.

- **Eberhardt, L. E., R. A. Garrott, and W. C. Hanson.** 1983. Winter movements of arctic foxes, *Alopex lagopus*, in a petroleum development area. *Canadian Field-Naturalist* **97**:66-70.
- **Eide, N. E., P. M. Eid, P. Prestrud, and J. E. Swenson.** 2005. Dietary responses of arctic foxes *Alopex lagopus* to changing prey availability across an Arctic landscape. *Wildlife Biology* **11**:109-121.
- **Eide, N. E., C. Nellemann, and P. Prestrud.** 2001. Terrain structure and selection of denning areas by arctic foxes on Svalbard. *Polar Biology* **24**:132-138.
- Elmhagen, B., M. Tannerfeldt, and A. Angerbjorn. 2002. Food-niche overlap between arctic and red foxes. *Canadian Journal of Zoology* **80**:1274-1285.
- Elmhagen, B., M. Tannerfeldt, P. Verucci, and A. Angerbjorn. 2000. The arctic fox (*Alopex lagopus*): an opportunistic specialist. *Journal of Zoology* **251**:139-149.
- **Fay, F. H., and R. O. Stephenson.** 1989. Annual, seasonal, and habitat-related variation in feeding-habits of the arctic fox (*Alopex-Lagopus*) on St-Lawrence-Island, Bering Sea. *Canadian Journal of Zoology* **67**:1986-1994.
- **Furgal, C. M., S. Innes, and K. M. Kovacs.** 1996. Characteristics of ringed seal, *Phoca hispida*, subnivean structures and breeding habitat and their effects on predation. *Canadian Journal of Zoology* **74**:858-874.
- Gagnon, C.-A., M.-C. Cadieux, G. Gauthier, E. Lévesque, A. Reed, and D. Berteaux. 2004. *Analyses and reporting on 15 years of biological monitoring from Bylot Island, Sirmilik National Park of Canada*. Université Laval, Québec City, Québec, Canada.
- **Garrott, R. A., and L. E. Eberhardt.** 1987. Arctic fox. Pages 394-406 in M. Novak, J. A. Baker, M. E. Obbard, and B. Malloch, editors. *Wild furbearer management and conservation in North America*. Ontario Trappers Association, Toronto, Ontario, Canada.
- Garrott, R. A., L. E. Eberhardt, and W. C. Hanson. 1983. Arctic fox den identification and characteristics in northern Alaska. *Canadian Journal of Zoology* **61**:423-426.
- Gauthier, G., J.-F. Giroux, A. Reed, A. Béchet, and L. Bélanger. 2005. Interactions between land use, habitat use and population increase in greater snow geese: what are the consequences for natural wetlands? *Global Change Biology* **11**:856-868.
- **Hammill, M. O., and T. G. Smith.** 1991. The role of predation in the ecology of the ringed seal in Barrow Strait, Northwest Territories, Canada. *Marine Mammal Science* 7:123-135.

- Hersteinsson, P., A. Angerbjorn, K. Frafjord, and A. Kaikusalo. 1989. The arctic fox in Fennoscandia and Iceland: management problems. *Biological Conservation* **49**:67-81.
- **Hiruki, L. M., and I. Stirling.** 1989. Population-dynamics of the arctic fox, *Alopex lagopus*, on Banks Island, Northwest Territories. *Canadian Field-Naturalist* **103**:380-387.
- **Kapel, C. M. O.** 1999. Diet of arctic foxes (*Alopex lagopus*) in Greenland. *Arctic* **52**:289-293.
- **Korhonen, H., S. Alasuutari, A. Makinen, and P. Niemel.** 1997. Inter and intraspecific competition between the fox species *Alopex lagopus* and *Vulpes vulpes*: an evaluation trial under penned conditions. *Polar Biology* **17**:330.
- **Lydersen, C., and I. Gjertz.** 1987. Population parameters of ringed seals (*Phoca hispida* Schreber, 1775) in the Svalbard area. *Canadian Journal of Zoology* **65**:1021-1027.
- **Macpherson, A. H.** 1964. A northward range extension of the red fox in the eastern Canadian Arctic. *Journal of Mammalogy* **45**:138-140.
- **Macpherson, A. H.** 1969. *The dynamics of Canadian arctic fox populations*. Department of Indian Affairs and Northern Development, Ottawa, Ontario, Canada.
- Mowbray, T. B., F. Cooke, and B. Ganter. 2000. Snow goose (*Chen caerulescens*). *In* A. Poole and F. Gill, editors. *The Birds of North America*, *No. 514*. The Birds of North America Inc., Philadelphia, Pennsylvania, USA.
- **Prestrud, P.** 1992. Physical Characteristics of arctic fox (*Alopex lagopus*) dens in Svalbard. *Arctic* **45**:154-158.
- **Reed, A., J.-F. Giroux, and G. Gauthier.** 1998. Population size, productivity, harvest, and distribution. Pages 5-31 *in* D. J. Batt, editor. *The greater snow goose: report of the Arctic Goose Habitat Working Group.* Arctic Goose Joint Venture Special Publication. U. S. Fish and Wildlife Service and Canadian Wildlife Service, Washington, D.C., USA and Ottawa, Ontario, Canada.
- **Reed, A., R. J. Hughes, and H. Boyd.** 2002. Patterns of distribution and abundance of greater snow geese on Bylot Island, Nunavut, Canada 1983-1998. *Wildfowl* **53**:53-65.
- **Reed, E. T, G. Gauthier, and J. F. Giroux.** 2004. Effects of spring conditions on breeding propensity of greater snow goose females. *Animal Biodiversity and Conservation* **27**:35-46.
- Reed, E. T., J. Bêty, J. Mainguy, G. Gauthier, and J. -F. Giroux. 2003. Molt migration in relation to breeding success in greater snow geese. *Arctic* 56:76-81.

- **Reed, E. T, G. Gauthier, and J. -F. Giroux.** 2004. Effects of spring conditions on breeding propensity of greater snow goose females. *Animal Biodiversity and Conservation* **27**:35-46.
- **Roth, J. D.** 2002. Temporal variability in arctic fox diet as reflected in stable-carbon isotopes; the importance of sea ice. *Oecologia* **133**:70-77.
- Rudzinski, D. R., H. B. Graves, A. B. Sargeant, and G. L. Storm. 1982. Behavioral interactions of penned red and arctic foxes. *Journal of Wildlife Management* **46**:877-884.
- **Sklepkovych, B. O., and W. A. Montevecchi.** 1996. Food availability and food hoarding behaviour by red and arctic foxes. *Arctic* **49**:228-234.
- **Smith, T. G.** 1976. Predation of ringed seal pups (*Phoca hispida*) by the arctic fox (*Alopex lagopus*). *Canadian Journal of Zoology* **54**:1610–1616.
- Smits, C. M. M., C. A. S. Smith, and B. G. Slough. 1988. Physical characteristics of arctic fox (*Alopex lagopus*) dens in northern Yukon Territory, Canada. *Arctic* 41:12-16.
- **Szor, G., D. Berteaux, and G. Gauthier.** 2008. Finding the right home: distribution of food resources and terrain characteristics influence selection of denning sites and reproductive dens in arctic foxes. *Polar Biology* **31**:351-362.
- **Tannerfeldt, M., and A. Angerbjörn.** 1998. Fluctuating resources and the evolution of litter size in the arctic fox. *Oikos* **83**:545-559.
- **Tannerfeldt, M., B. Elmhagen, and A. Angerbjorn.** 2002. Exclusion by interference competition? The relationship between red and arctic foxes. *Oecologia* **132**:213-220.
- Wrigley, R. E., and D. R. M. Hatch. 1976. Arctic fox migrations in Manitoba. *Arctic* **29**:147-158.

APPENDIX 2. Series of questions used as guide for the semi-directive interviews held during the first phase of the research, from May to September 2005.

Interviewee Personal Data

- 1. Where were you born?
- 2. What year where you born?
- 3. Have you lived in this area for a long time?
- 4. Did you live somewhere else (and if so, for how long)?
- 5. Are you still going on the land for hunting and camping? If yes, how often and at what time of the year?
- 6. If no, when did you stop going on the land and for how many years did you go before you stopped?
- 7. Can you tell me in which area you spend the most time when you go out on the land (if applicable)? Which area do you know the most?

Snow Geese (Kanguq, Qavii, Kanguara)

Hunting

- 1. Do you harvest snow geese?
- 2. Can you show me where on the map (young adult compared to now)?
- 3. How frequently do you hunt geese? What time of the year?
- 4. Did you hunt geese more or less in the past?
- 5. Can you comment on the method you use to harvest geese?
- 6. Is the method similar or different than method use in the past?
- 7. I heard of people driving geese on the ice to kill them, have you heard of this method?
- 8. Have you heard of geese fences made of rocks?
- 9. What kind of geese are the best for hunting? Do they have young geese with them? What I mean is there are groups with young ones and it seems there are groups without.

Eggs

- 1. Do you gather goose eggs?
- 2. Can you show me where on the map (young adult compared to now)?
- 3. How frequently do you gather eggs, and what time of the year?
- 4. Did you gather eggs more or less frequently in the past?

Migration

- 1. Can you show me on the map where you see geese arriving first in the spring?
- 2. When do you see geese leave the area?
- 3. What happens at that moment, do they leave all at the same time?
- 4. Can you show me their travel routes?
- 5. Do you remember times when migration was unusually early or late?

Nesting

- 1. Where have you seen geese nesting? Where are the large groups?
- 2. During your lifetime, have you seen geese nesting in the same areas or have they moved to other areas (young adult compared to now)?
- 3. Do you have knowledge about where your parents, grandparents and other elders used to see large geese nesting areas?
- 4. Do these areas have names?
- 5. I have heard of a place called Qaversisit. Have you heard of this place? Can you tell me about his place? Is it a nesting place for geese?

Moulting

- 1. When do the geese start to molt their feathers? Do they all molt at the same time?
- 2. Do you know where geese go to molt their feathers?

Those who have a nest and goslings

Those who do not have nests

- 3. During your lifetime, have you observed that geese (those that do not have young) always go to molt their feathers in the same place?
- 4. Do you have knowledge about where your parents, grandparents and other elders used to see geese molting?

Numbers

- 1. Have you noticed any similarities or change in the number of geese you see today compared to before (young adult compared to now)?
- 2. Do you remember any exceptional years when you saw very many or very few geese? What was special in that/those year(s) that could have affected the geese?

Goose Health

- 1. Have you noticed if geese are healthier, similarly healthy, or less healthy now than they were before (young adult compared to now)?
- 2. Do you remember anything that stands out that you have noticed concerning the health of geese?

Community use and values

- 1. Can you please comment on why are geese important to you, to your culture or to your children and grandchildren?
- 2. Do the people use geese now the same way that they use to long time ago?

Final comment about the geese

1. Do you have any other comment or old stories you would like to make regarding the geese?

Arctic and red foxes (Tiriganniaq, Qiangaqtuq, Kajuqtuq)

Hunting

- 1. Do you trap or hunt arctic and/or red Foxes?
- 2. If you still hunt or trap foxes on a regular basis, how frequently do you go out to trap/hunt them?
- 3. If you don't trap them now, have you trapped them in the past, and for how many years?
- 4. Can you show me on the map where you trap foxes (young adult compared to now)?
- 5. Are the areas different for the arctic and the red foxes?
- 6. Do you know of other places used by trappers to get foxes?
- 7. Did you go out to trap foxes more or less in the past?
- 8. What time of the year do you trap foxes (identify on calendar)?
- 9. Can you comment on the method you use to trap foxes?
- 10. Is the method similar or different than methods use in the past?
- 11. Which are the best foxes to trap?

Moulting

- 1. At what time of the year do you see the white fur appearing on the arctic Foxes?
- 2. At what time of the year does the fur of the arctic foxes start to turn completely white?

Red foxes

- 1. Have you always seen red foxes in the area? If not, when did you see them for the first time?
- 2. Did you ever hear your parents, grandparents or other elders talking about the first time they saw the red foxes? When did they see them for the first time?
- 3. What happened after the arrival of the red fox?
- 4. How did people react when they saw red foxes for the first time?
- 5. Have you ever seen arctic and red foxes at the same time? What were they doing?

Differences between arctic and red foxes

1. What are the major differences between red and arctic foxes? (behavior, food, intelligence, relation to humans)

Habitat used for Reproduction

- 1. Can you show me on the maps areas that are good for the Foxes to reproduce, to build a den? Why are these areas good?
- 2. Can you show me places where you have seen fox dens? Can you show me dens that are:
 - a. -old
 - b. -new (last ten years)
 - c. -are these dens occupied by arctic or red foxes?
- 3. Are some areas better for the red foxes than the arctic fox?
- 4. Do you know of dens that were abandoned, or arctic fox dens taken over by red foxes?

Feeding Habitat

- 1. Can you show me on the maps areas that are good for the Foxes to feed?
- 2. Are the good areas the same for the arctic and red foxes? Why?
- 3. During the winter, where do you most often see the arctic fox? Do you see them on the land or on the ice?
- 4. And what about the red fox?
- 5. When you see arctic foxes during the winter, what are they generally doing?
- 6. When you see arctic foxes eating a carcass, what type of animal is it usually (seals and what kind, walruses, whales)?
- 7. When arctic foxes are eating a carcass, do they eat the fat, the meat, or both?

Temporal and spatial trends in distribution and abundance

- 1. Do you know of any places where you used to see arctic and/or red foxes and where you do not find them anymore? Or where there are fewer foxes?
- 2. Is the number of foxes you see today similar or different compared to when you were younger?
- 3. Are there places where your parents, grandparents or other elders used to see many arctic and red foxes that are different than today? Can you show me these places on the maps?
- 4. What are the consequences of those differences?

Fox Health

- 1. Is the health of the foxes the same, or have you seen changes in their health from time to time? What are the signs that tell you that their health has changed?
- 2. Have you seen foxes that are particularly in bad health?

Threats and disturbance

- 1. Can you describe any threat to foxes that you know of?
- 2. Do you think foxes avoid places where you find humans?

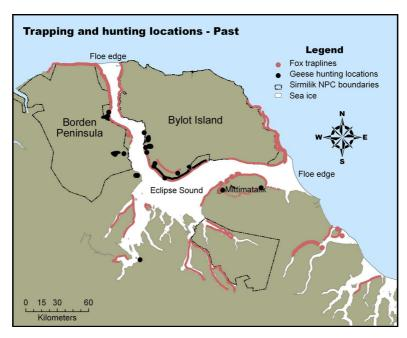
Community use and Values

- 1. Can you please comment on why are foxes important to you, to your children and grandchildren?
- 2. Do the people use foxes now the same way that they used to long time ago?
- 3. What do you use Foxes for today?

Final comment about the foxes

1. Do you have any other comments you would like to make regarding the Foxes, any old stories or interesting thing?

APPENDIX 3. Biographical and land use pattern information concerning the elders and hunters consulted during the project. This information provided a temporal and spatial context for the TEK recorded.



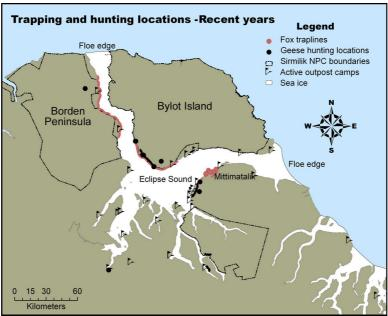


Figure A3.1 Past (up to the late 1970s) and recent (1980s and current) areas used for fox trapping and goose hunting by the local experts from Mittimatalik, Nunavut, Canada interviewed. Flags represent the locations of outpost camps currently used to hunt or fish species such as caribou, ringed seals, narwhals, arctic char, fox and geese.

The 21 local experts interviewed included six women and 15 men. Nine were elders no longer hunting actively, five were elders actively hunting and seven were active hunters. The average age of the informants was 68 years. Two were born in the 1920s, eleven in the 1930s, five in the early 1940s, two in the early 1950s and one in 1978. All but two informants spent the major part of their active life in the Mittimatalik area. Local experts interviewed thus contributed, on average, 50 years of experience on the land. Eighteen informants had trapped foxes actively when they were young, but most reduced trapping activities in the mid 1960s, when settling in Mittimatalik, or in the early 1980s, when the fur economy collapsed. Three still trapped actively, while the others continued to trap opportunistically. Thirteen experts considered themselves goose hunters, both in the past and currently, and egg gatherers. Four stated they hunted and gathered eggs, but not as much as other hunters. Four were neither goose hunters nor egg gatherers. According to these local experts, geese were never as important a resource as foxes, and therefore much less energy was spent hunting geese compared to trapping foxes.

Areas used to trap foxes and hunt geese have declined dramatically in the recent decades (Fig. A3.1). Up to the late 1970s, traplines covered a large portion of the inlets and coastlines of the study area. Informants explained that traplines were located near the shorelines to facilitate transportation by dog team and to allow seal hunting while trapping. Goose hunting grounds used to be spread all around the south shore of Bylot Island, but are now more concentrated on the southern tip of the island. On Baffin Island, informants now hunt geese in areas closer to Mittimatalik. While hunting and trapping areas associated with geese and foxes have contracted, some informants (n = 12) still hunt other species over vast areas. Two informants, for instance, spend a large portion of each year living and hunting 120 km west of Mittimatalik, and many outposts camps are still active throughout the area (Fig. A3.1). From sea ice freezing in October to sea ice break up in July, the two floe edges and Eclipse Sound (Fig. A3.1) are also heavily used for narwhal, polar bear and seal hunting. Inland areas on Baffin Island are also used for caribou hunting. Through the use of SBX radios, there is now much communication between the camps and exchanges of information over large areas.